# Savannah River Site Directions and Maps

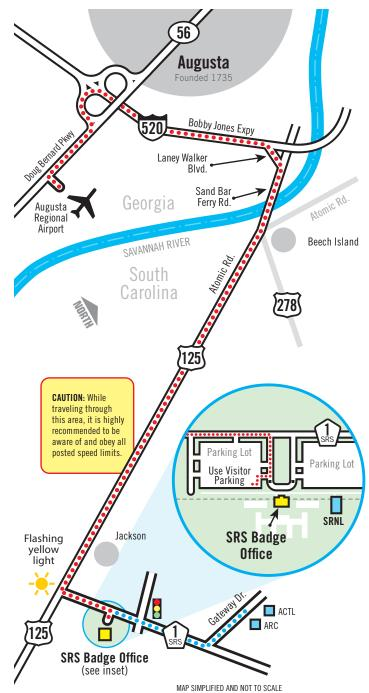
#### **Directions from Augusta Regional Airport**

To SRS, SRNL, the Applied Research Center (ARC) and the Aiken County Technology Laboratory (ACTL)

- Exiting Augusta Regional Airport, turn right onto Doug Bernard Pkwy; follow for approximately 2.4 miles to I-520 (Bobby Jones Expressway). Stay in the left hand lane.
- At the signal light, make a left onto the entrance ramp to I-520 East.
- Follow I-520 East to the Laney Walker Blvd exit, about 4.6 miles. Take the Laney Walker Blvd exit and make a right onto Laney Walker Blvd. Stay in the right hand lane.
- After about 0.5 miles, turn right onto Sand Bar Ferry Rd./East GA 28 and follow across the Sand Bar Ferry Bridge and the Savannah River into South Carolina, approximately 1 mile.
- Continue east on SC 28 through Beech Island and follow the signs for Hwy 125, about 1.7 miles. Stay in the right hand lane.
- 0.2 miles beyond McDonald's, bear right onto the Hwy 125 South ramp.
- Continue on Hwy 125 through Jackson, S.C. to a yellow flashing caution light, aproximately 9.8 miles.
- Turn left at the flashing caution light onto the SRS Road 1 (see the inset map for the Badge Office and parking). SRS/SRNL will be on the right side of SRS Road 1 after about 2.5 miles.
- In most cases, you must make arrangements with your host in advance and visit the Badge Office for access to SRS or SRNL.

#### For the Aiken County Technology Laboratory (ACTL) and Applied Research Center (ARC): Continue on SRS Road 1 for about 2.5 miles past the SRS parking lots.

- Turn left onto Gateway Drive and travel aproximately 1.2 miles. ACTL and ARC will be on the right.
- In most cases, you must make arrangements with your SRS/ SRNL host in advance for access to either ACTL or the CHR.



### **Directions and Maps**

#### Savannah River Site 2 of 3

#### **Directions from Aiken**

## To SRS, SRNL, the Applied Research Center (ARC) and the Aiken County Technology Laboratory (ACTL)

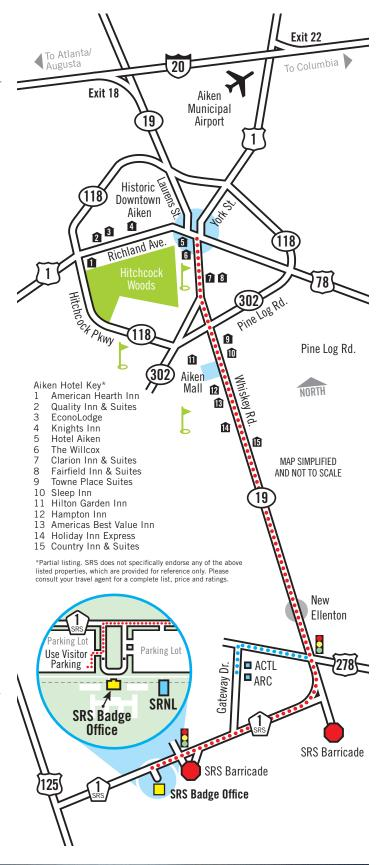
- Beginning in downtown Aiken, at the intersection of Richland Ave. and Chesterfield St., turn south onto Chesterfield St. You will pass the Aiken County Courthouse on your left. Hotels and restaurants are available throughout this area.
- After crossing Colleton Ave., keep to the left. This road becomes Whiskey Rd./Hwy 19 near the intersection of South Boundary.
- Continue straight. Applebee's, Clarion Inn & Suites and Fairfield Inn & Suites will be on your left in about 1.4 miles.
- Continuing south for 1 mile will put you at the intersection of Whiskey Rd. and Pine Log Rd. You are now on the south side of Aiken; hotels and restaurants are available throughout this area.
- Continue south for an additional 9.6 miles, through New Ellenton, to the intersection of Hwy 19 and Hwy 278.

#### For the Aiken County Technology Laboratory (ACTL) and Applied Research Center (ARC): Make a right turn onto Hwy 278 at the light and travel approximately 2 miles.

- Turn left onto Gateway Drive, which will be marked with a sign for the Savannah River Research Campus.
- ACTL is on the left in 0.3 miles.
- ACR is on the left in 0.4 miles.
- In most cases, you must make arrangements with your SRS/SRNL host for access to either ACTL or ACR.

## For SRS/SRNL: Continue south on Whiskey Rd./Hwy 19, crossing the Hwy 278. Get into the right lane and bear right onto SRS Road 2.

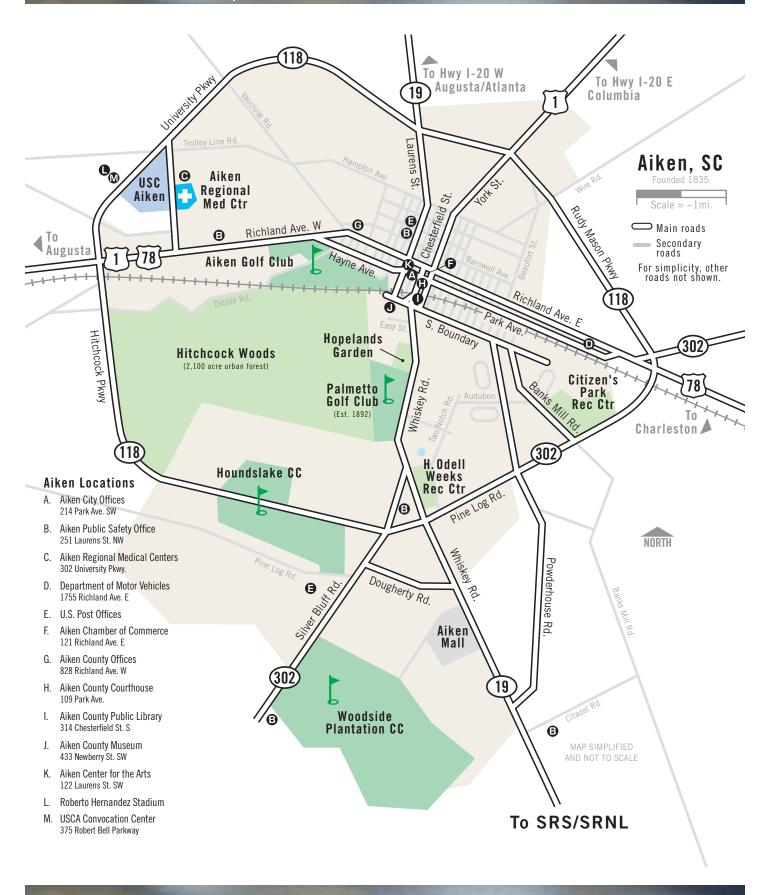
- Continue west on SRS Road 1 for 4.8 miles.
- SRS/SRNL parking lots are on the left side of SRS Road 2, shortly after the traffic signal at Green Pond Rd.
- In most cases, you must make arrangements with your SRS/ SRNL host and visit the Badge Office for access to either SRS or SRNL.



The Savannah River Site is owned by the U.S. Department of Energy, and is managed and operated by Savannah River Nuclear Solutions.

## **Directions and Maps**

#### Savannah River Site | 3 of 3



The Savannah River Site is owned by the U.S. Department of Energy, and is managed and operated by Savannah River Nuclear Solutions.